

EGU Today

DAILY NEWSLETTERFROM THE GENERAL ASSEMBLY

FRIDAY APRIL 24 2009


Planetary cores: Motions, evolution and effects on the compass needle

The dynamos of planetary cores have profound effects on the magnetic field of planetary bodies. Some phenomena in the early solar system induced magnetic fields in planetesimals and larger bodies, whereas other processes caused the internal magnetism of some bodies (e.g. Mars) to decline. This session concentrates on the state and evolution of metallic cores and the conditions under

How past climate changes could be relevant to our future

The geologic record shows evidence for climatic changes occurring at a variety of time scales. And today, Earth's climate is rapidly changing again. Most paleoclimate research has focused primarily on long term temperature trends over the past centuries to the past millennium. The role of human activity in present-day and future climate change, however, is best assessed by looking at relatively recent changes in atmospheric circulation patterns and drought. Climatic variations are caused both by intrinsic random variations of the climate system and by external drivers, like volcanic eruptions, changes in solar activity and human induced greenhouse gas emissions. Using climate models and paleoclimate reconstructions, one can examine the relative importance

which internal magnetic fields may develop or disappear. MPRG11/GMPV26/PS10, Friday 17:30-19:00, Room 37 Convener: Simona Costin



Surface magnetic field of the Earth (above) and Mars (below) dynamo computer simulation (Stanley et al., 2008, Science)

of random, natural variability and these external factors. This will ultimately lead to better predictions of how human activities will influence Earth's climate. Michael Mann, one of the world's most renowned climate scientists, gave a press conference on the latest developments in this field. Today, he will bring together paleoclimatologists working on higher-resolution proxy information and climate modellers simulating the climate of the last millennium, with a strong focus on regional and seasonal changes.

CL10, Friday April 24 08:30–12:00, Room 13 Convener: Michael Mann




The cryosphere: For how much longer?

Arctic ice shelves have undergone dramatic recent losses from which they will likely not recover, while mountain glacier retreat is accelerating at a global scale. This Union Symposium is geared towards the general public and gives a broad overview on the present state and possible future constraints of the polar and mountain cryosphere. It focuses on five critical topics within the context of climate change: The results of the IPY (International Polar Year) 2007-

2009, the state of the Mountain Glaciers, Permafrost and Arctic Sea Ice. It will be presented to you by four invited speakers, Luke Copland from Canada, Larry Hinzman from Alaska, Wilfried Haeberli from Switzerland and David Carlson from the UK. Key issues are building information into prediction of the cryosphere, accelerated worldwide glacier shrinkage, hydrological and ecological consequences of thawing permafrost due to global warming and accelerated collapse of arctic ice shelves. US4, Friday April 24 13:30-14:50, Room D

Convener: Carmen de Jong



The ice attached to Ellesmere Island has been reduced by almost a quarter. Warm air temperatures and reduced sea-ice conditions in the region have added to the breakup. One ice shelf, the 50 sq km Markham shelf, has completely broken off and is now adrift in the Arctic Ocean.

Threatening volcanoes

Volcanoes may quickly evolve from a state of dormancy to unrest, potentially leading to hazardous explosive When critical eruptions. data from previous activity is missing, however, it is a major challenge to forecast the likelihood and nature of an eruption at a reawakening volcano. Quantitative data from active volcanoes is needed to improve our capabilities on volcanic hazard mitigation.

What are the critical monitoring parameters that help assessing the state of a volcano? NH3.1/GMPV22, Friday 08:30-12:00, Room 29

Convener: Erika Vye



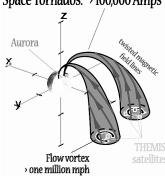
Giant electrical tornados in outer space

Tornados on Earth are among the most violent storms, capable of enormous destruction with wind speeds of 200 mph and more. Yet these are tiny compared to the "space tornados" that impress with plasma flow speeds of more than one million mph and beautiful auroras. NASA's THEMIS spacecraft discovered that these flow vortices generate currents of more than one hundred thousand Amps in space and channel them into the ionosphere. The flow vortices are composed of rotating clouds of charged particles, called plasma, with embedded twisted magnetic field lines. Located about forty thousand miles away from

Earth, they span a volume of approximately the size of the Earth or larger. While these intense currents do not cause any direct harm to humans, they can damage man-made structures, such as power transformers, on the ground.

ST8, Friday April 24 15:30-17:00, Room 5 **Convener: Andreas Keiling**

Space Tornados: > 100,000 Amps



Space tornados span a volume of approximately the size of the Earth or larger

Securing the world's future resources: **High technology** exploration

Exploration for minerals and geothermal energy are essential activities for securing the world's supply of mineral resources and energy. They are among the most challenging applications of geoscientific methods. Geothermal fields and many types of mineral deposits form when heat and metals are transported in subsurface fluid flow systems in the Earth's crust. These hydrothermal systems are characterised by complex interaction of physical processes such as heat transfer. rock deformation, fluid flow, solute transport and chemical reaction, all of which occur in a dynamic and evolving geological environment. Because hydrothermal mineral systems may share many characteristics with presentday geothermal systems, the quantitative techniques developed for mineralisation systems studies are increasingly and successfully applied to geothermal system studies.

ERE7, Friday April 24 13:30-15:00, Room 2 **Convener: Klaus Gessner**

















EGU 2009 in figures

A total of 12.977 abstracts were submitted, resulting in 4789 oral (37%) and 8188 poster (63%) presentations

Top 4 contributors

Hydrological Sciences 1640 abstracts **Atmospheric Sciences** 1368 abstracts Climate: Past, Present and Future 1323 abstracts

Natural Hazards

1304 abstracts

52 registered journalists produced a wealth of newspaper and magazine articles, radio and TV programmes

15.000 copies of EGU Today were distributed

Press Centre

Suite F (Yellow Level) Contacts for the media

+43 676 3199567/68 egu-press@landforms.org

Dick van der Wateren

Spokesman EGU, +31 6 54604741

Nora Witmans

+31 6 11342146

Pieter Boeder

+31 6 10139300

Colophon

EGU Today 2009 **Landforms Science & Media Thomas Kruijer Rogier Overkamp**

